

URBAN WATER CYCLE TOUR

THE CITY OF WACO IS RESPONSIBLE FOR:

- OVER 900 MILES OF WATER MAINS
- MORE THAN 12,500 WATER VALVES
 - 4,200 FIRE HYDRANTS
- OVER 800 MILES OF SANITARY SEWER MAINS
 - MORE THAN 13,000 SEWER MANHOLES
 - OVER 37,300 SEWER CONNECTIONS

URBAN WATER CYCLE TOUR QUESTIONS:

ARE YOU CONCERNED WHERE YOUR DRINKING WATER COMES FROM?

- a. VERY
- **b.** ONLY WHEN MY SERVICE GETS INTERRUPTED
- c. NEVER

DO YOU KNOW WHAT A DISSOLVED AIR FLOTATION PLANT IS?

- a. YES
- b. NO

DO YOU KNOW WHAT THE ANNUAL WATER QUALITY REPORT IS AND DO YOU READ IT?


- a. YES
- b. NO



BOSQUE RIVER WATERSHED












LAKE WACO DAM











MOUNT CARMEL WATER TREATMENT PLANT



MOUNT CARMEL WATER TREATMENT PLANT



MOUNT CARMEL WATER TREATMENT PLANT





WACO METROPOLITAN AREA REGIONAL SEWERAGE SYSTEM (WMARSS)



WACO METROPOLITAN AREA REGIONAL SEWERAGE SYSTEM (WMARSS)



WACO METROPOLITAN AREA REGIONAL SEWERAGE SYSTEM (WMARSS)





FOR MORE INFORMATION:

- WWW.WACO-TEXAS.COM/CMS-WATER/
- CONTACT:
 - NORA SCHELL —CITY OF WACO -PROGRAM COORDINATOR LAKE WACO WETLANDS
 - NORAS@WACOTX.GOV
 - OR 254-848-9654