# Lake Cypress Springs

## 2022 Fisheries Management Survey Report

PERFORMANCE REPORT

As Required by

FEDERAL AID IN SPORT FISH RESTORATION ACT

**TEXAS** 

FEDERAL AID PROJECT F-221-M-4

INLAND FISHERIES DIVISION MONITORING AND MANAGEMENT PROGRAM

#### Prepared by:

Quintin Dean, Assistant District Management Supervisor and Timothy J. Bister, District Management Supervisor Inland Fisheries Division Marshall District, Marshall, Texas

David Yoskowitz, Ph.D. Executive Director

Timothy Birdsong Director, Inland Fisheries

July 31, 2023





## Contents

Contents	i
Survey and Management Summary	1
Introduction	2
Reservoir Description	2
Angler Access	
Management History	
Methods	3
Results and Discussion	4
Fisheries Management Plan for Lake Cypress Springs, Texas	5
Objective-Based Sampling Plan and Schedule (2023–2027)	6
Literature Cited	8
Tables and Figures	9
Water Level	9
Reservoir Characteristics	9
Boat Ramp Characteristics	10
Harvest Regulations	10
Stocking History	11
Objective-Based Sampling Plan for 2022–2023	12
Structural Habitat Survey	13
Aquatic Vegetation Survey	13
Gizzard Shad	14
Bluegill	15
Channel Catfish	16
Spotted Bass	17
Largemouth Bass	18
White Crappie	19
Proposed Sampling Schedule	20
APPENDIX A – Catch rates for all species from all gear types	21
APPENDIX B – Man of sampling locations	22

## **Survey and Management Summary**

Fish populations in Lake Cypress Springs were surveyed in 2022 using electrofishing and in 2023 using tandem hoop netting. Historical data are presented with the 2022-2023 data for comparison. This report summarizes the results of the surveys and contains a management plan for the reservoir based on those findings.

**Reservoir Description:** Lake Cypress Springs is a 3,461-acre impoundment located on Big Cypress Creek in the Cypress River Basin. The reservoir is in Franklin County. Habitat features consist of bulkhead, boat docks, rocky shoreline, riprap, and limited aquatic vegetation.

**Management History**: Important sport fish include Channel Catfish, Largemouth Bass, and crappie. All sport fish at Lake Cypress Springs have historically been managed with statewide harvest regulations. Florida Largemouth Bass were stocked in this reservoir in 1980, 1992 and 2015 to improve the quality of the Largemouth Bass fishery. Hydrilla, first discovered in the reservoir in the 1970s, has been absent since 2007. Triploid Grass Carp were stocked in 1997 and 2006 to control hydrilla. Additionally, a native aquatic plant restoration project was initiated by Franklin County Water District in 2003 to increase plant diversity and provide additional habitat. Environmental conditions and Grass Carp herbivory have resulted in unstable submersed aquatic plant coverage in the reservoir.

#### **Fish Community**

- Prey species: Threadfin Shad were present in the 2022 survey. Gizzard Shad relative abundance has increased since previous surveys while Bluegill relative abundance has decreased. Longear Sunfish and Redear Sunfish were also present in the 2022 survey.
- Channel Catfish: Tandem hoop nets were used in 2023 to survey the Channel Catfish population and to reduce the mortality of other species normally caught in gill nets. Channel Catfish size structure was similar to previous surveys, however relative abundance decreased.
- Black Basses: Spotted Bass were more abundant than Largemouth Bass in recent surveys, largely due to the lack of submersed vegetation in the reservoir. Spotted Bass up to 13 inches and Largemouth Bass up to 21 inches were collected in 2022.
- **Crappie:** Both White and Black Crappie were present in the reservoir. White Crappie were more abundant and larger fish were collected compared to Black Crappie in the 2022 tandem hoop netting survey.

Management Strategies: Conduct electrofishing in 2024 and 2026 to monitor the black bass community to assess any changes that may require further investigation. Continue to use tandem hoop nets to monitor the Channel Catfish and crappie populations. An angler creel survey will be conducted from March through May 2027. Conduct annual aquatic vegetation surveys to monitor for the presence of hydrilla and any other invasive species. Technical guidance will be given to the controlling authority regarding an integrated approach to invasive aquatic vegetation management when applicable. Vegetation surveys will also help monitor reestablishment of aquatic vegetation. When aquatic vegetation is at a level that will provide adequate habitat, Lone Star Bass stockings will be requested to enhance the quality and trophy potential of the fishery. All sport fish will continue to be managed under statewide harvest regulations.

### Introduction

This document is a summary of fisheries data collected from Lake Cypress Springs in 2022-2023. The purpose of the document is to provide fisheries information and make management recommendations to protect and improve the sport fishery. While information on other fishes was collected, this report deals primarily with major sport fishes and important prey species. Historical data are presented with the 2022-2023 data for comparison.

### Reservoir Description

Lake Cypress Springs is a 3,461-acre impoundment constructed in 1970 on Big Cypress Creek in the Cypress River Basin. It is located in Franklin County approximately 10 miles south of Mt. Vernon. The controlling authority is Franklin County Water District (FCWD). Primary water uses are municipal and industrial water supply and public recreation. It has a watershed of approximately 75 square miles and a shoreline length of 43 miles. Lake Cypress Springs is eutrophic, with a mean TSI cl-a of 61.7 (Texas Commission on Environment Quality 2022). Average annual water fluctuation is 2-2.5 feet (Figure 1). Aquatic vegetation has been sparse in recent years. The shoreline is highly developed and approximately 800 boat docks were present on the reservoir. Other descriptive characteristics for Lake Cypress Springs are listed in Table 1.

### **Angler Access**

Lake Cypress Springs has 5 public boat ramps maintained by the FCWD and all are in excellent condition. Numerous bank fishing opportunities are available at most FCWD parks, and a fishing pier is located at Mary King Park. Additional characteristics are recorded in Table 2.

### Management History

**Previous management strategies and actions:** Management strategies and actions from the previous survey report (Bister and Stadig 2019) included:

1. Hydrilla monitoring and management.

Action: Annual surveys have been conducted but no hydrilla has been observed.

2. Improve fish habitat.

**Action:** No action taken. Plans for native vegetation establishment are on-going. Lack of suitable habitat continues to prohibit stocking of Florida Largemouth bass fingerlings.

**Harvest regulation history:** Sport fishes in Lake Cypress Springs have been managed with statewide regulations (Table 3). The statewide harvest regulation for Channel Catfish and Blue Catfish was changed in 2021 to no minimum length limit with 25 fish daily bag limit (in any combination), of which no more than 10 fish can be over 20 inches in length.

**Stocking history:** Blue Catfish and Walleye were stocked but populations did not establish. Channel Catfish have been stocked numerous times from the late 1960s to the early 1990s. These stockings were done to supplement limited recruitment. Florida Largemouth Bass were stocked in 1980, 1992, and 2015. Triploid Grass Carp were stocked at a rate of 5 fish per vegetated acre (2,200 fish) in 1997 to control hydrilla. A re-stocking of 1,000 Triploid Grass Carp was conducted in 2006. A complete stocking history is available in Table 4.

**Vegetation/habitat management history:** Hydrilla has been present in the reservoir since the 1970s and was the dominant aquatic plant through the 1990s. Coverage typically approached 10% of the reservoir and reached a peak in 1996 at 13.5% (434 acres). FCWD was granted a permit to stock Triploid Grass Carp in 1997 (2,200 fish). Hydrilla fly larvae were also introduced in 1997 as an additional control measure. Hydrilla declined to <1% coverage after these biological control measures were implemented. This was likely the result of a combination of the biological control efforts and cold winter temperatures prior to the decline. In 2003, a native aquatic plant restoration project was initiated by FCWD to increase plant diversity and available fish habitat. Hydrilla coverage began to increase (11.9%)

in 2005, 14.7% in 2006) as the number of Grass Carp remaining in the reservoir declined due to natural mortality. The FCWD was permitted to stock an additional 1,000 Triploid Grass Carp (2.5 fish/hydrilla acre) in January 2006. By 2007, all submersed vegetation had declined to trace amounts. This was likely the result of Grass Carp herbivory combined with environmental conditions. Since 2006, limited amounts of native submerged vegetation have been observed, and no hydrilla has been observed since 2006. In addition to native aquatic plant restoration, FCWD has also conducted mechanical removal of *Lyngbia* algae and American lotus. TPWD released alligatorweed flea beetles to control alligatorweed.

**Water transfer:** Lake Cypress Springs is controlled by the FCWD, who is a wholesale water supplier to four entities. These include the cities of Mount Vernon and Winnsboro as well as the Cypress Springs Special Utility District (rural water supply). All three of these have water intake structures on Lake Cypress Springs. FCWD also provides water to the City of Mount Pleasant. Water for Mount Pleasant is released from Lake Cypress Springs downstream into Lake Bob Sandlin, at which point it is removed by the City of Mount Pleasant. No interbasin transfer is known to exist.

### **Methods**

Surveys were conducted to achieve survey and sampling objectives in accordance with the objective-based sampling (OBS) plan for Lake Cypress Springs (Bister and Stadig 2019). Primary components of the OBS plan are listed in Table 5. All survey sites were randomly selected, and all surveys were conducted according to the Fishery Assessment Procedures (TPWD, Inland Fisheries Division, unpublished manual revised 2022).

**Electrofishing** – Largemouth Bass, Spotted Bass, sunfishes, Gizzard Shad, and Threadfin Shad were collected by electrofishing (1 hour at 12, 5-min stations). Catch per unit effort (CPUE) for electrofishing was recorded as the number of fish caught per hour (fish/h) of actual electrofishing. Ages for Largemouth Bass were determined using otoliths from 13 randomly selected fish (range 13.0 to 14.9 inches).

**Tandem hoop nets** – Channel Catfish and crappie were collected using 10 tandem hoop-net series at 10 stations. Nets were baited with soap and deployed for 2-night soak durations. CPUE for tandem hoop netting was recorded as the number of fish caught per tandem hoop net series (fish/series). Ages for crappie were determined using otoliths from 13 randomly selected fish (range 9.0 to 10.9 inches).

**Statistics** – Sampling statistics (CPUE for various length categories), structural indices [Proportional Size Distribution (PSD), terminology modified by Guy et al. 2007], and condition indices [relative weight ( $W_r$ )] were calculated for target fishes according to Anderson and Neumann (1996). Index of Vulnerability (IOV) was calculated for Gizzard Shad (DiCenzo et al. 1996). Standard error (SE) was calculated for structural indices and IOV. Relative standard error (RSE = 100 X SE of the estimate/estimate) was calculated for all CPUE.

**Habitat** – Vegetation surveys were conducted in 2019–2022 to monitor hydrilla, alligatorweed, and any other invasive species. Habitat was assessed with the digital shapefile method (TPWD, Inland Fisheries Division, unpublished manual revised 2022).

Water level – Source for water level data was the United States Geological Survey (USGS 2023).

### **Results and Discussion**

**Habitat:** A habitat survey was last conducted in 2010 (Bister 2011) and changes have been negligible. Littoral zone habitat consisted primarily of bulkhead with boat docks and natural shoreline (Table 6). Less than 1% of the reservoir's surface area contained aquatic vegetation in 2022 (Table 7). Hydrilla has not been detected in the reservoir since 2006.

**Prey species:** Threadfin Shad were present in the 2022 survey (Appendix A). Electrofishing catch rate of Gizzard Shad in 2022 was 555.0/h, which was higher than previous surveys in 2020 (421/h) and 2018 (324/h; Figure 2). Index of Vulnerability (IOV) for Gizzard Shad was higher than previous surveys and indicating that 66% of Gizzard Shad were available to existing predators. Total CPUE of Bluegill in 2022 (295/h) was lower than it was in the previous surveys (2020 = 422/h; 2018 = 432/h) and most were < 6-inches (Figure 3). Longear Sunfish and Redear Sunfish were also present in the 2022 survey (Appendix A). The overall abundance of prey species provided sufficient forage for sport fish in the reservoir.

**Channel Catfish:** The tandem hoop net catch rate of Channel Catfish was 17.7/series with fish ranging in size from 8 to 27 inches (Figure 4). Total CPUE in 2023 was lower than 2019 (59.3/nn). Relative standard error for CPUE was higher than the objective-based sampling objective (RSE < 25) in 2019 (46) and 2023 (31) due to one net series catching many more fish than other series. Fish body condition was good with mean  $W_r \ge 90$  for all inch groups, which indicated adequate prey availability.

**Black Basses:** The electrofishing catch rate and size structure of Spotted Bass has remained relatively consistent over the last several years (Figure 5). Electrofishing total CPUE was 160.0/h in 2022, 134.0/h in 2020, and 170.0/h in 2018. The range of PSD values ranged from 25 to 30 over the last 3 surveys. Spotted Bass up to 17 inches were collected during the 2020 survey and abundance remains high.

Largemouth Bass relative abundance has been lower than Spotted Bass during recent surveys, likely due to the lack of submersed vegetation in the reservoir. The electrofishing total catch rate of Largemouth Bass in 2022 was 33.0/h, a decrease from previous surveys (Figure 6). The proportion of fish above the minimum length limit ( $\geq$  14 inches, CPUE-14) was similar in 2022 to the previous two surveys (Figure 6). In 2022, growth of Largemouth Bass was fast; mean age at 14 inches (13.0 to 14.8 inches) was 1.6 years (N = 13; range = 1 - 3 years) and was higher than that of 2018 when Largemouth Bass mean age at 14 inches 2.0 years (N = 14; range = 1 - 5 years) (Bister and Stadig 2018). Largemouth Bass body condition was adequate with mean  $W_r$  for most inch groups  $\geq$  90, indicating ample prey availability (Figure 6). Brice and Bister (2007) reported higher Largemouth Bass catch rates during years where submersed vegetation was also present. The lack of available littoral habitat likely drives the lower abundance of Largemouth Bass in Lake Cypress Springs.

**Crappie:** Both Black and White Crappie were present in the reservoir. White Crappie were more abundant (3.3/series) and had fish of larger sizes (up to 15 inches) compared to Black Crappie (0.1/series) in the 2023 tandem hoop netting survey (Figure 7, Appendix A). Crappie body condition was moderate with mean  $W_r$  for most inch groups  $\geq 80$ . Growth of White Crappie was moderate; mean age at 10 inches (9.3 to 10.4 inches) was 2.1 years (N = 10; range = 1 - 4 years). Anecdotal information has suggested that crappie can be collected using tandem hoop nets. The effectiveness of this sampling gear was marginal at meeting sampling objectives for each crappie species independently. However, if future tandem hoop netting surveys are based on White Crappie and Black Crappie combined, sampling objectives will have a higher chance of being met.

### Fisheries Management Plan for Lake Cypress Springs, Texas

Prepared - July 2023

#### **ISSUE 1:**

Hydrilla has not been observed in Lake Cypress Springs since 2006 but has caused access issues in the past. In 1997, 2,200 Triploid Grass Carp were stocked, and an additional 1,000 were stocked in 2006, which has eliminated the hydrilla and nearly all native submerged vegetation from the reservoir. However, the effectiveness of Grass Carp will decline as the population ages, allowing for the return of hydrilla. Additional vegetation surveys are needed to monitor for the presence of hydrilla and continued cooperation with the FCWD regarding treatment if it returns.

#### MANAGEMENT STRATEGY

- 1. Conduct annual aquatic vegetation surveys to monitor trends and estimate coverage of hydrilla.
- 2. Work with FCWD and encourage an integrated approach to controlling hydrilla if recreational access becomes problematic upon its return.

#### **ISSUE 2:**

Fish habitat is limited in Lake Cypress Springs. When the reservoir was constructed, the lake basin was clear-cut, leaving very little submerged standing timber. Additionally, Grass Carp have eliminated nearly all submerged vegetation in the lake, further reducing habitat. Artificial fish habitat installation and native aquatic vegetation planting has been conducted in the past. Future efforts to improve fish habitat in the reservoir would be beneficial to cover-seeking fish populations. The reservoir has the potential to support a quality Largemouth Bass population under improved habitat conditions. The Largemouth Bass population and aquatic vegetation need to be monitored to assess changes that warrant further management actions (i.e., stocking).

#### MANAGEMENT STRATEGIES

- 1. Continue to work with FCWD on issues related to improving fish habitat in the reservoir through their native aquatic vegetation restoration program.
- 2. Consider projects to install additional artificial fish habitat structures.
- 3. Monitor submerged and emergent aquatic vegetation to be able to request Lone Star Bass fingerlings, which are 2<sup>nd</sup> generation offspring of pure Florida strain ShareLunker Largemouth Bass that have proven to be able to grow to ≥ 13 pounds, at 1,000/km of shoreline when habitat becomes conducive to supporting such a stocking.

#### **ISSUE 3:**

Many invasive species threaten aquatic habitats and organisms in Texas and can adversely affect the state ecologically, environmentally, and economically. For example, zebra mussels can multiply rapidly and attach themselves to any available hard structure, restricting water flow in pipes, fouling swimming beaches, and plugging engine cooling systems. Giant salvinia and other invasive vegetation species can form dense mats, interfering with recreational activities like fishing, boating, skiing, and swimming. The financial costs of controlling and/or eradicating these types of invasive species are significant. Additionally, the potential for invasive species to spread to other river drainages and reservoirs via watercraft and other means is a serious threat to all public waters of the state.

#### MANAGEMENT STRATEGIES

- Cooperate with the controlling authority to post appropriate signage at access points around the reservoir.
- 2. Contact and educate marina owners about invasive species, and provide them with posters, literature, etc. so that they can in turn educate their customers.
- 3. Educate the public about invasive species through the use of media and the internet.
- 4. Make a speaking point about invasive species when presenting to constituent and user groups.
- 5. Keep track of (i.e., map) existing and future inter-basin water transfers to facilitate potential invasive species responses.

## Objective-Based Sampling Plan and Schedule (2023–2027)

#### Sport fish, forage fish, and other important fishes:

Sport fishes in Lake Cypress Springs include Largemouth Bass, Spotted Bass, Channel Catfish, White Crappie, and Black Crappie. Known important forage species include Bluegill, Gizzard Shad, and Threadfin Shad.

#### Low-Density/Underutilized Fisheries:

White Bass are present in this reservoir, but abundance is low due to lack of suitable spawning habitat. No directed angling effort was observed during the 2014/2015 angler creel survey.

#### Survey objectives, fisheries metrics, and sampling objectives:

**Black Bass:** The last creel survey on Lake Cypress Springs (June 2014 through May 2015) estimated 50% of directed angling effort was for black bass. Largemouth Bass are managed with a 14-inch minimum length limit. Spotted Bass are abundant in the reservoir and contribute to the overall harvest of black bass by anglers. Trend data on relative abundance and size structure have been collected biennially during fall nighttime electrofishing with 1 hour of effort at 12, 5-minute stations. Continuation of biennial trend data in this reservoir with fall nighttime electrofishing will allow for determination of any large-scale changes in the Largemouth Bass and Spotted Bass populations that may spur further investigation.

A minimum of 12 randomly selected 5-min electrofishing sites will be sampled in 2022 and 2024, but sampling will continue at up to 3 additional random sites until 50 stock-sized fish of either Largemouth Bass or Spotted Bass are collected and the RSE of CPUE-Stock is  $\leq$  25. Past sampling has usually achieved an RSE of CPUE-Stock <25, so we are confident we will achieve this level of precision with the minimum sampling effort. A maximum of 15 stations will be sampled.

Survey objectives for Largemouth Bass and Spotted Bass will include size structure (PSD and length frequency), relative abundance (CPUE-Total and CPUE-Stock), condition (mean  $W_r$  using lengths and weights from up to 10 fish per inch group). Largemouth Bass growth (mean age at 14 inches using a sample size of 13 fish between 13.0 and 14.9 inches) will also be evaluated.

**Crappie:** Trap netting for White Crappie and Black Crappie was discontinued after 2010 due to poor historical catch rates. However, a crappie fishery does exist. Crappie accounted for 8% of directed angling effort during the 2014/2015 creel survey. Even though traditional trap netting has been unsuccessful in collecting population trend data, an alternative method would allow detection of any large-scale changes in the crappie populations that may require further investigation.

Anecdotal information has suggested that crappie can be collected using tandem hoop nets. The effectiveness of this sampling gear was marginal at meeting sampling objectives for White Crappie and Black Crappie individually but combining the species during future sampling should be more successful in

meeting objectives. Therefore, we will record length and weight data for crappie collected during the Spring 2027 Channel Catfish survey (10 baited tandem hoop net series). No sampling objectives will be set for crappie. Crappie growth (mean age at 10 inches using a sample size of 13 fish between 9.0 and 10.9 inches) will be evaluated. Inferences about the crappie population will be made from data collected during a spring quarter creel survey in 2027.

**Channel Catfish:** We will continue to survey the Channel Catfish population with 10 baited hoop net series with 2-night soak time in 2027. A target of 100 stock-size fish should provide an adequate PSD estimate per the tandem hoop net procedures (PSD within 10% with 80% confidence, 75-140 fish are recommended (TPWD, Inland Fisheries Division, unpublished manual revised 2022). Hoop net CPUE has been variable therefore no objective for RSE will be set.

**Forage Fish:** Trend data on relative abundance and size structure of sunfish, Gizzard Shad, and Threadfin Shad have been collected biennially. Continuation of sampling, as per Largemouth Bass above, will allow for monitoring of large-scale changes in sunfish and shad relative abundance and size structure. No additional effort will be expended beyond effort necessary to achieve black bass objectives. Instead, Largemouth Bass body condition can provide information on forage abundance, vulnerability, or both relative to predator density. Relative weight of Largemouth Bass ≥ 8" TL will be determined from their length/weight data (maximum of 10 fish weighed and measured per inch class).

**Habitat:** Lake Cypress Springs has had hydrilla in the past and was managed with triploid grass carp. It is important to monitor this reservoir annually to identify growth of any invasive species. We will conduct annual invasive aquatic vegetation surveys to monitor for any regrowth of hydrilla or other invasive species. A structural habitat survey will be conducted in 2026.

**Creel Survey:** Angler trend data on Lake Cypress Springs was last collected using a roving creel survey from June 2014 through May 2015. Angler effort during the previous survey primarily occurred during the spring quarter. Therefore, angler trend data will be monitored using a roving creel survey from March through May of 2027. Interviews will be conducted during five randomly selected weekend days and four randomly selected weekdays.

### **Literature Cited**

- Anderson, R. O., and R. M. Neumann. 1996. Length, weight, and associated structural indices. Pages 447-482 in B. R. Murphy and D. W. Willis, editors. Fisheries techniques, 2nd edition. American Fisheries Society, Bethesda, Maryland.
- Bister, T. J. 2011. Lake Cypress Springs, 2010 fisheries management survey report. Texas Parks and Wildlife Department, Federal Aid Report F-221-M-3, Austin.
- Bister, T. J. and M. H. Stadig. 2019. Lake Cypress Springs, 2018 fisheries management survey report. Texas Parks and Wildlife Department, Federal Aid Report F-221-M-3, Austin.
- Brice, M. W., and T. J. Bister. 2007. Statewide freshwater fisheries monitoring and management program survey report for Lake Cypress Springs, 2006. Texas Parks and Wildlife Department, Federal Aid Report F-30-R, Austin.
- DiCenzo, V. J., M. J. Maceina, and M. R. Stimpert. 1996. Relations between reservoir trophic state and Gizzard Shad population characteristics in Alabama reservoirs. North American Journal of Fisheries Management 16:888-895.
- Guy, C. S., R. M. Neumann, D. W. Willis, and R. O. Anderson. 2007. Proportional size distribution (PSD): a further refinement of population size structure index terminology. Fisheries 32(7): 348.
- Texas Commission on Environmental Quality. 2022. Trophic classification of Texas reservoirs. 2022 Texas Water Quality Inventory and 303 (d) List, Austin. 17 pp.
- United States Geological Society (USGS). 2023. National water information system: Web interface. Available: http://waterdata.usgs.gov/tx/nwis (March 2023).

## **Tables and Figures**

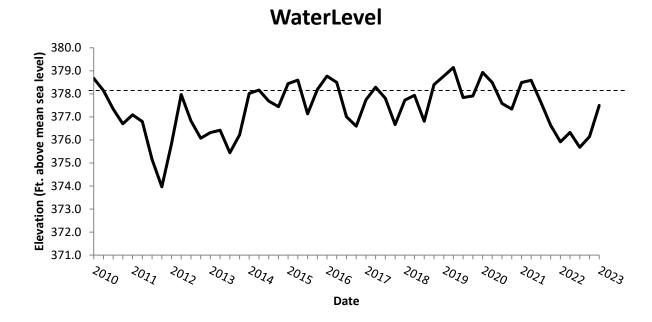


Figure 1. Monthly water level elevations in feet above mean sea level (MSL) recorded for Lake Cypress Springs, Texas. Horizontal dashed line denotes conservation pool elevation (378.0 MSL) (USGS 2023).

Table 1. Characteristics of Lake Cypress Springs, Texas.

Characteristic Description	
Year constructed	1970
Controlling authority	Franklin County Water District
County	Franklin
Reservoir type	Tributary
Shoreline development index (SDI)	5.2
Conductivity	133 μS/cm

Table 2. Boat ramp characteristics for Lake Cypress Springs, Texas, August 2022. Reservoir elevation at time of survey was 378 feet above mean sea level.

Boat ramp	Latitude Longitude (dd)	Public	Parking capacity (N)	Elevation at end of boat ramp (ft)	Condition
Guthrie Park	33.06487 -95.14173	Υ	15	368	Excellent, no access issues
Dogwood Park	33.05185 -95.14268	Υ	20	368	Excellent, no access issues
Mary King Park	33.05496 -95.17019	Υ	15	370	Excellent, no access issues
Overlook Park	33.06348 -95.16818	Υ	30	369	Excellent, no access issues
Walleye Park	33.06205 -95.15261	Υ	10	368	Excellent, no access issues

Table 3. Harvest regulations for Lake Cypress Springs, Texas.

Species	Bag limit	Length limit
Catfish: Channel Catfish and Blue Catfish, their hybrids and subspecies	25 (only 10 ≥ 20 inches)	None
Catfish, Flathead	5	18-inch minimum
Bass, White	25	10-inch minimum
Bass, Largemouth	5 <sup>a</sup>	14-inch minimum
Bass: Spotted	5ª	None
Crappie: White and Black Crappie, their hybrids and subspecies	25 (in any combination)	10-inch minimum

<sup>&</sup>lt;sup>a</sup> Daily bag for Largemouth Bass and Spotted Bass = 5 fish in any combination.

Table 4. Stocking history of Lake Cypress Springs, Texas. FRY = fry; FGL = fingerling; AFGL = advanced fingerling; ADL = adults; UNK = Unknown.

Species	Year(s) Stocked	Number of Years	Number Stocked	Size
Blue Catfish	1982–1987	3	13,147	AFGL
Channel Catfish	1966 1970–1983 1984–1993	1 6 7	5,500 242,985 39,045	AFGL FGL AFGL
Redear Sunfish	1967	1	2,750	UNK
Bluegill x Green Sunfish	1997	1	500	FGL
Largemouth Bass	1971	1	690,000	FRY
Florida Largemouth Bass	1980 1980 1992 2015	1 1 1 1	9,900 111,000 172,394 70,570	FGL FRY FGL FGL
Black Crappie	1966	1	2,750	FGL
Walleye	1970–1972	3	4,653,460	FRY
Triploid Grass Carp	1997 2006	1 1	2,200 1,000	ADL ADL

Table 5. Objective-based sampling plan components for Lake Cypress Springs, Texas 2022–2023.

Gear/target species	Survey objective	Metrics	Sampling objective
Electrofishing			
Largemouth Bass	Abundance	CPUE-Stock	RSE-Stock ≤ 25
	Size structure	PSD, length frequency	N ≥ 50 stock
	Age-and-growth	Age at 14 inches	N = 13, 13.0 - 14.9 inches
	Condition	Wr	10 fish/inch group (max)
Tandem hoop netting			
Channel Catfish	Abundance	CPUE-Stock	
	Size structure	PSD, length frequency	N ≥ 100 stock
	Condition	$W_r$	10 fish/inch group (max)
Crappie	Abundance	CPUE-Stock	RSE-Stock ≤ 25
	Size structure	PSD, length frequency	N ≥ 50 stock
	Condition	Wr	10 fish/inch group (max)

Table 6. Survey of structural habitat types, Lake Cypress Springs, Texas, 2010 (Bister 2011).

Habitat type	Estimate (miles)	% of total
Bulkhead	5.1	10.9
Bulkhead with boat docks	26.3	56.0
Natural	14.4	30.6
Rocky	1.2	0.3

Table 7. Survey of aquatic vegetation, Lake Cypress Springs, Texas, 2018–2022. Surface area (acres) is listed with percent of total reservoir surface area in parentheses.

Vegetation	2018	2019	2020	2021	2022
Native submersed					
Native floating-leaved	90.0 (2.6)				
Native emergent	3.0 (<0.1)				4.8 (<0.1)
Non-native					
Alligatorweed (Tier III)*	<1.0 (<0.1)	<1.0 (<0.1)	1 (<0.1)	<1.0 (<0.1)	

<sup>\*</sup>Tier III is Watch Status

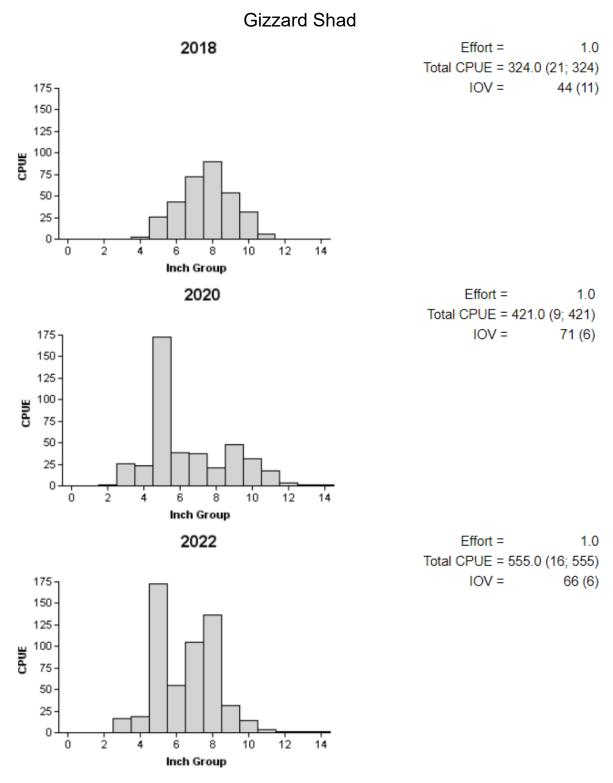


Figure 2. Number of Gizzard Shad caught per hour (CPUE) and population indices (RSE and N for CPUE and SE for IOV are in parentheses) for fall electrofishing surveys, Lake Cypress Springs, Texas, 2018, 2020, and 2022.

#### Bluegill 2018 Effort = 1.0 Total CPUE = 422.0 (20; 422) PSD = 140 14 (2) 120 100 80 60 40 20 0 ż ò 6 Inch Group 2020 Effort = 1.0 Total CPUE = 432.0 (11; 432) PSD = 23 (5) 140 120 100 80 60 40 20 Ó Inch Group 2022 Effort = 1.0 Total CPUE = 295.0 (20; 295) PSD = 140 18 (2) 120 100 80 60 40 20 ò 4 6 Inch Group

Figure 3. Number of Bluegill caught per hour (CPUE) and population indices (RSE and N for CPUE and SE for size structure are in parentheses) for fall electrofishing surveys, Lake Cypress Springs, Texas, 2018, 2020, and 2022.

### **Channel Catfish**

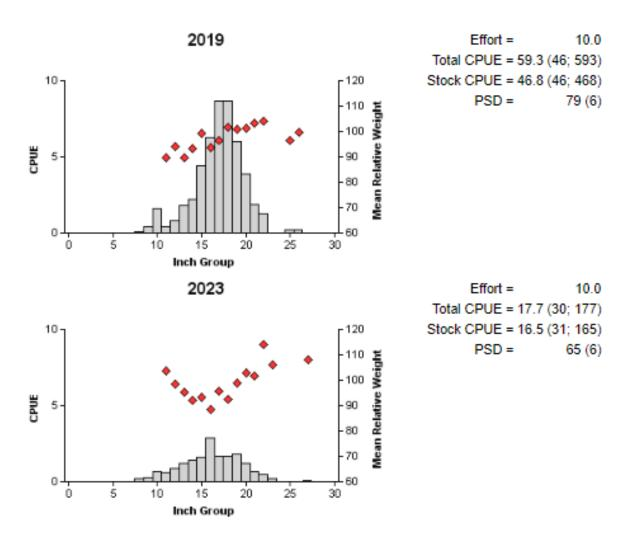


Figure 4. Number of Channel Catfish caught per net series (CPUE, bars), mean relative weight (diamonds), and population indices (RSE and N for CPUE and SE for size structure are in parentheses) for spring baited hoop net surveys, Lake Cypress Springs, Texas, 2019 and 2023.

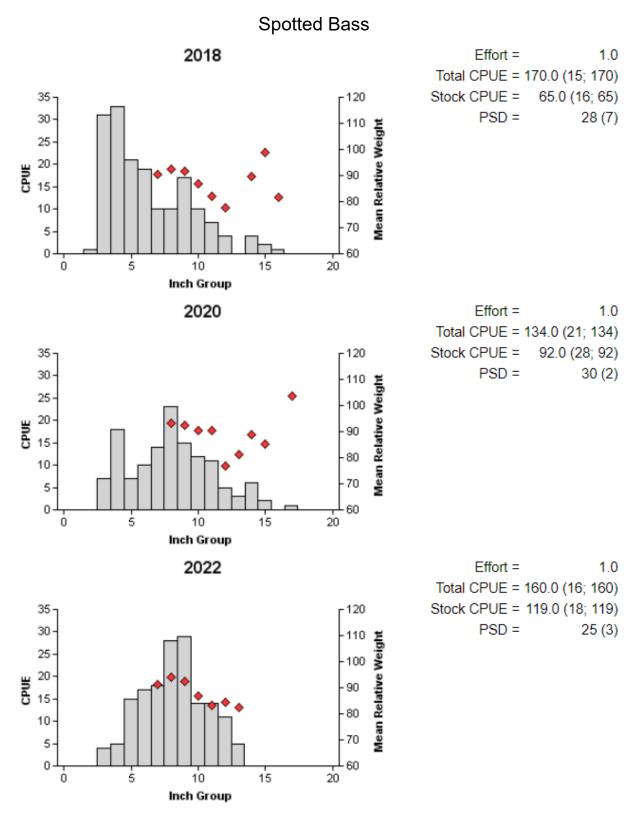


Figure 5. Number of Spotted Bass caught per hour (CPUE, bars), mean relative weight (diamonds), and population indices (RSE and N for CPUE and SE for size structure are in parentheses) for fall electrofishing surveys, Lake Cypress Springs, Texas, 2018, 2020, and 2022.

### Largemouth Bass

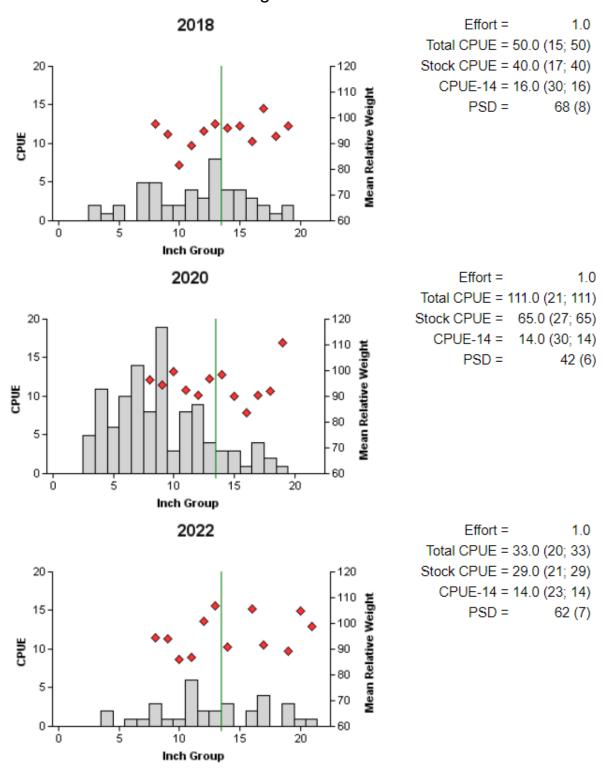


Figure 6. Number of Largemouth Bass caught per hour (CPUE, bars), mean relative weight (diamonds), and population indices (RSE and N for CPUE and SE for size structure are in parentheses) for fall electrofishing surveys, Lake Cypress Springs, Texas, 2018, 2020, and 2022. Vertical lines indicate minimum length limit.

## White Crappie

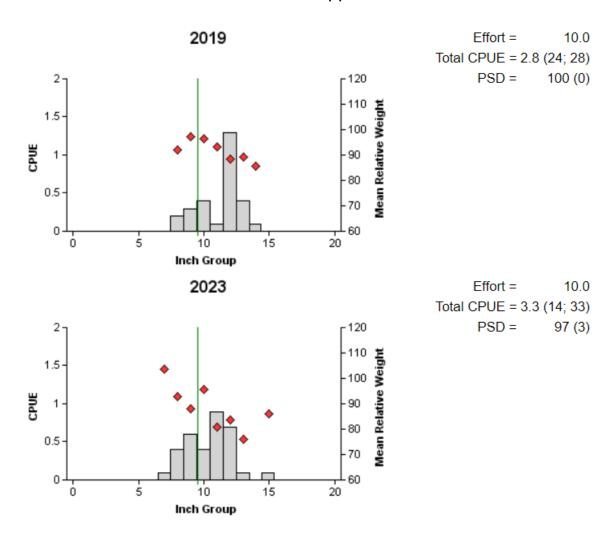


Figure 7. Number of White Crappie caught per net night (CPUE, bars), mean relative weight (diamonds), and population indices (RSE and N for CPUE and SE for size structure are in parentheses) for spring baited hoop net surveys, Lake Cypress Springs, Texas, 2023. Vertical line indicates minimum length limit

## **Proposed Sampling Schedule**

Table 8. Proposed sampling schedule for Lake Cypress Springs, Texas. Survey period is June through May. Baited tandem hoop netting surveys are conducted in the spring, while electrofishing surveys are conducted in the fall.

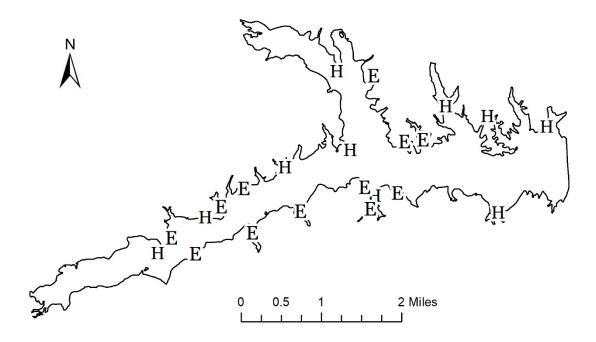
		Survey year				
	2023-2024	2024-2025	2025-2026	2026-2027		
Angler Access				Х		
Structural Habitat				Χ		
Vegetation	X	Χ	Χ	Χ		
Electrofishing – Fall		Χ		Χ		
Baited tandem hoop netting				Χ		
Creel Survey- Spring				Χ		
Report				Χ		

## APPENDIX A - Catch rates for all species from all gear types

Number (N) and catch rate (CPUE, with RSE in parentheses) of all target species collected from all gear types from Lake Cypress Springs, Texas, 2020-2023. Sampling effort was 10 net series for tandem hoop netting and 1 hour for electrofishing.

	Tandem	Hoop Netting	Electrofishing			
Species	2023		2020		2022	
-	N	CPUE	N	CPUE	N	CPUE
Gizzard shad			421	421 (9)	555	555 (16)
Threadfin shad			102	102 (37)	101	101 (26)
Channel catfish	177	17.7 (30)				
Redbreast sunfish			6	6 (67)		
Warmouth			2	2 (67)		
Bluegill			432	432 (11)	295	295 (20)
Longear sunfish			124	124 (25)	111	111 (19)
Redear sunfish			18	18 (40)	10	10 (49)
Redspotted sunfish			9	9 (72)		
Spotted bass			134	134 (21)	160	160 (16)
Largemouth bass			111	111 (21)	33	33 (20)
White crappie	33	3.30 (14)				
Black crappie	1	0.10 (100)				

## **APPENDIX B – Map of sampling locations**



Location of sampling sites, Lake Cypress Springs, Texas, 2022-2023. Tandem hoop netting, and electrofishing stations are indicated by H and E, respectively. Water level was near full pool at time of sampling.



#### Life's better outside.®

In accordance with Texas State Depository Law, this publication is available at the Texas State Publications Clearinghouse and/or Texas Depository Libraries.

© Texas Parks and Wildlife, PWD RP T3200-1282 (08/2023)

TPWD receives funds from the USFWS. TPWD prohibits discrimination on the basis of race, color, religion, national origin, disability, age, and gender, pursuant to state and federal law. To request an accommodation or obtain information in an alternative format, please contact TPWD on a Text Telephone (TTY) at (512) 389-8915 or by Relay Texas at 7-1-1 or (800) 735-2989 or by email at accessibility@tpwd.texas.gov. If you believe you have been discriminated against by TPWD, please contact TPWD, 4200 Smith School Road, Austin, TX 78744, or the U.S. Fish and Wildlife Service, Office for Diversity and Workforce Management, 5275 Leesburg Pike, Falls Church, VA 22041.